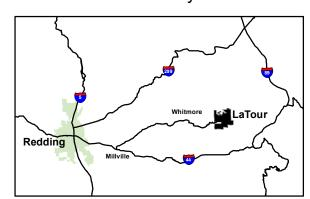
CALIFORNIA DEPARTMENT OF FORESTRY & FIRE PROTECTION CAL SINCE 1885

LaTour Demonstration State Forest

Shasta-Trinity Unit



LaTour Facts

Established
Total Acreage
Timber Acreage
Elevation
Annual precipitation
Temperature

Average stand volume
Average growth per acre

1946 9,033 7,530

3,800' to 6,740' 46" (mainly snow) 0 F (Winter)

90+ F (Summer)

21,233 board feet per acre over 12" dbh

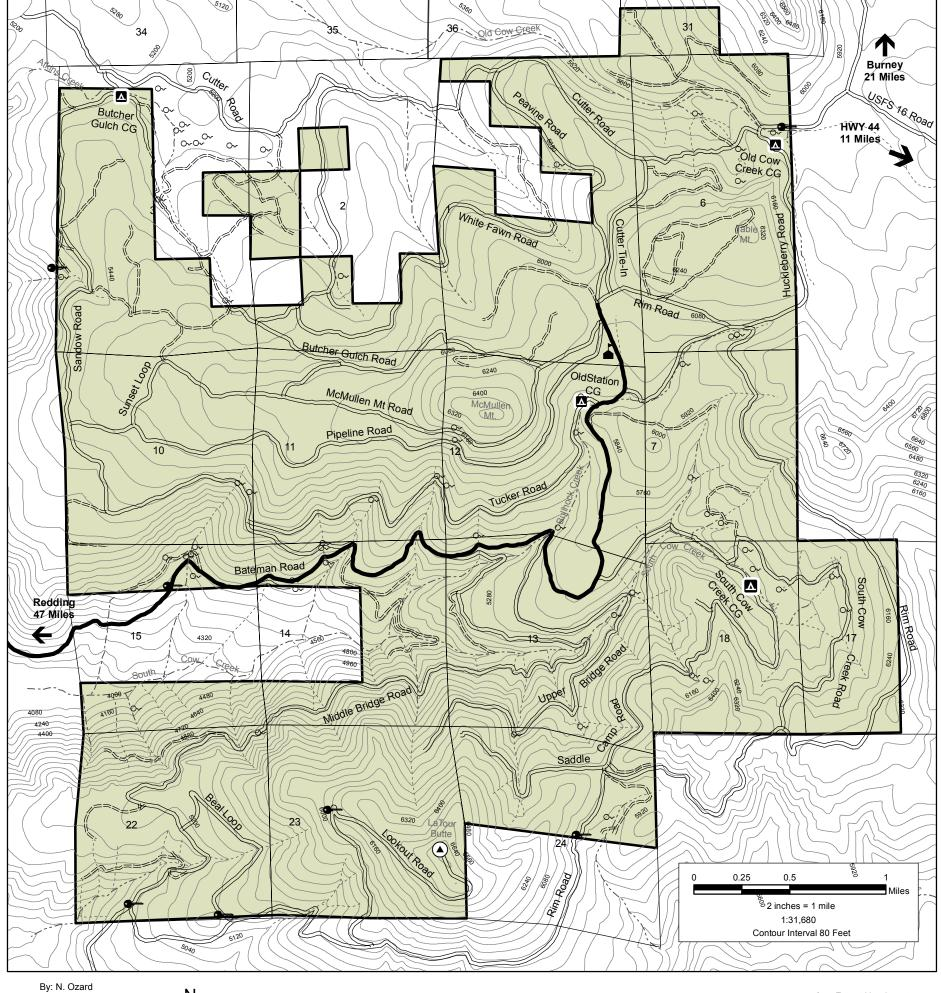
472 board feet per year

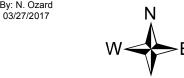
A Few Reminders

To make your stay at LaTour Demonstration State Forest enjoyable here are a few reminders:

- Campgrounds are designed for single family use. Group camping, in excess of ten people in a single site, is not allowed. Groups need to have a minimum of one campsite for every ten people.
- 2. Campgrounds have a two week limit per site.
- 3. Maintain a clean camp. Use trashcans. If cans are full, take your garbage with you.
- 4. Permits are required for firewood and Christmas tree cutting and can be purchased at the CAL Fire Shasta-Trinity Unit Headquarters in Redding.
- 5. Use motor vehicles only on the existing roadways. Drive cautiously.
- 6. Hunting is not allowed near the Forest Headquaters during hunting season. Observe posted closures.
- 7. Discharging of firearms in or around campgrounds or the Forest Headquarters is prohibited.
- 8. Be careful with cigarettes, matches and fire.
- 9. Enjoy this timberland but do not deface the trees, litter the land or pollute the streams.

Campground	Spaces	Water	Toilet	Picnic Tables
South Cow Creek	4	No	Yes	4
Old Cow Creek	3	No	Yes	3
Butcher Gulch	2	No	Yes	2
Old Station	4	Yes	Yes	2





Primary road
Secondary dirt road
Bateman Road
Class 1 watercourse
Class 2 watercourse
Class 3 watercourse

Contours

Campground
Gates

Forest Headquarters

Lookout

Spring

LaTour Property Boundary